

Photo: Terry Morris, Tower OP-1.

Phan Rang Air Base


366th Security Police Squadron

Nui Dat Hill


Do Vinh, Phan Rang-Thap Cham, Ninh Thuan province, Vietnam

Photos by: Terry Morris


From April of 1966, 366th APS, until early Feb. 1967 these photos are the views that Panther Flight had. OP 2 had a 50 cal. that we were never trained on, but I'm sure we'd figure it out. The view as you can see there was nothing to the left and bomb dump to the right. There were K9s posted in front of us and the bomb dump. The 101st HQ was just on the Southern edge of the view. On the other side was our squadron area. First there were tents, then hootches and later barracks that I never saw the inside. Could only view them from atop Nui Dat. There were no paved roads on any side to my knowledge?



1. Phan Rang AB: Nui Dat Hill, 366th APS: Tent-Huts with Nui Dat Hill in background.



2. Phan Rang AB: Nui Dat Hill, 366th APS: Tent-Huts and wooden plank-walks for monsoon weather, with Nui Dat Hill in background.



3. Phan Rang AB: Nui Dat Hill, 366th APS: OP-2 Bunker, atop Nui Dat Hill.



4. Phan Rang AB: Nui Dat Hill, 366th APS: View from OP-2 Bunker, atop Nui Dat Hill. .50 cal machinegun.

We Take Care of Our Own

Click to Report BROKEN LINKS or Photos, or Comment