## **Đông Hà Air Field** DET 1/620th TCS Korat RTAFB 1966-1967

by Terry Sandman , Sgt USAF Security Police



Korat RTAFB was a self contained compound, about 150 yards long by 150 yards wide, located in the northeast corner of the larger Marine Combat Base. Two Air Force radar sites, Waterboy and Sky Spot, were located at Đông Hà Air Field. The base was about 12 miles south of the DMZ, well within NVA artillery range. There were 20 to 30 Air Force Security Police personnel assigned to the detachment with a Tech or Master Sergeant in charge.



1) Đông Hà Air Field, November 1966. Detail returning from escorting USAF surveyors near Quang Tri City. Taken in front of Security Police Operations and Armory Building.



The names left to right are: A2C Terry G. Sandman SSgt Eugene R. Castellow A2C Donald W. Cuddyer A2C Richard V. Kordas

## A2C C. Edward Way

I finally found the correct names through Ed Way. The group of 5 SPs standing in a row near a jeep in front of the SP Operations and Armory Building had just returned from escorting Air Force surveyors checking out a site near Quang Tri City. As we were unloading from the vehicles one of the AF surveyors asked us to group together and took this impromptu photo. Several weeks later, each of us received a copy of the photo from the surveyor. Needless to say, I was very surprised. I always wished that I had been able to thank him for that.



2) Đông Hà Air Field, 1967: Waterboy Radar site which controlled air traffic in the area. Typical bunker position manned by USAF Security Police, with minefield and barbed wire in front.



3) Sky Spot Radar site, which directed missions. View is of main gate entrance to the site with Security Police post behind sandbags on the left. This site took some direct hits by NVA 130mm artillery dug in to the DMZ. I hear the radar site had to eventually be moved to another base south, and out of range of NVA artillery. Đông Hà Air Field: DET 1/620th TCS, Korat RTAFB, Waterboy and Skyspot, by: Terry Sandman. Page-1. 1966.




4)Me and Mascot Josephine in front of one of our hooches.



5) Me again on the north berm perimeter bunker area. The material behind me is indicative of the constant construction that was going on to improve our conditions at Đông Hà Air Field.

6) I'm at Bunker #9 on the north berm perimeter. The barbed wire behind me marks the location of another minefield.



7) The south perimeter showing barbed wire and minefield. In the distance are some Marine bunker positions at the east end of the runway.





8) View of the road leading from Bunker #14, on the north side of the Air Base, to the ARVN compound and the town of Đông Hà Air Field beyond.



9) US Army Battery quad .50 caliber, located on top of an old French concrete bunker. This position is located just north of the Sky Spot radar site. The bunker was manned by our Security Police Detachment until the Army took it over in early 1967 and mounted the quad 50.

Đông Hà Air Field: DET 1/620th TCS, Korat RTAFB, Waterboy and Skyspot, by: Terry Sandman. Page-1. 1966.







11) Perimeter Bunker #31, on the southeast corner of the base.



12) US Army Battery twin 40mm track in position on the east berm perimeter.



13) Underground Security Police Command Post. It had communication with our posts by radio and landline. Also communication with the Marine CP (Rear Point), and Đà Nàng Air Base. *Note the old French Bunker next to it.* 



14) East berm perimeter, on the right, with the US Army twin 40mm track barely visible in the distance along the berm's top. Barbed wire and minefield is on the left.



15) View of east perimeter minefield and Highway #1 in the distance along the treeline. Take Highway #1 right to go to Quang Tri City. About 15 miles south. Quang Tri City was the provincial capital of Quang Tri Province. It was flattened by NVA artillery and tanks during the 1972 Easter Offensive, and no longer exists. Đông Hà Air Field is now the capital of Quang Tri Province.



16) A small ville just outside perimeter on the northeast corner of the base.




17) View of the east perimeter, and a Pagoda just beyond.



18) Our Mascot, Josephine.



19) Đà Nàng Air Base, August 1966. A1C Terry Sandman at what used to be called "Camp Đà Nàng". In the background can be seen the tent living quarters. When I came back through Đà Nàng in July 1967 this area had two story barracks on the site. There was a VC rocket attack on the Air Base my first night back, in July of 1967, and one of the two story barracks took a direct hit. Also, the Ammo Dump took a hit that made one heck of an explosion!



20) Đà Nàng Air Base August 1966. The barber shop at Camp Đà Nàng.

Pages: 12



Click to Report BROKEN LINKS or Photos, or COMMENT